

2004 Sacramento River Aerial Atlas

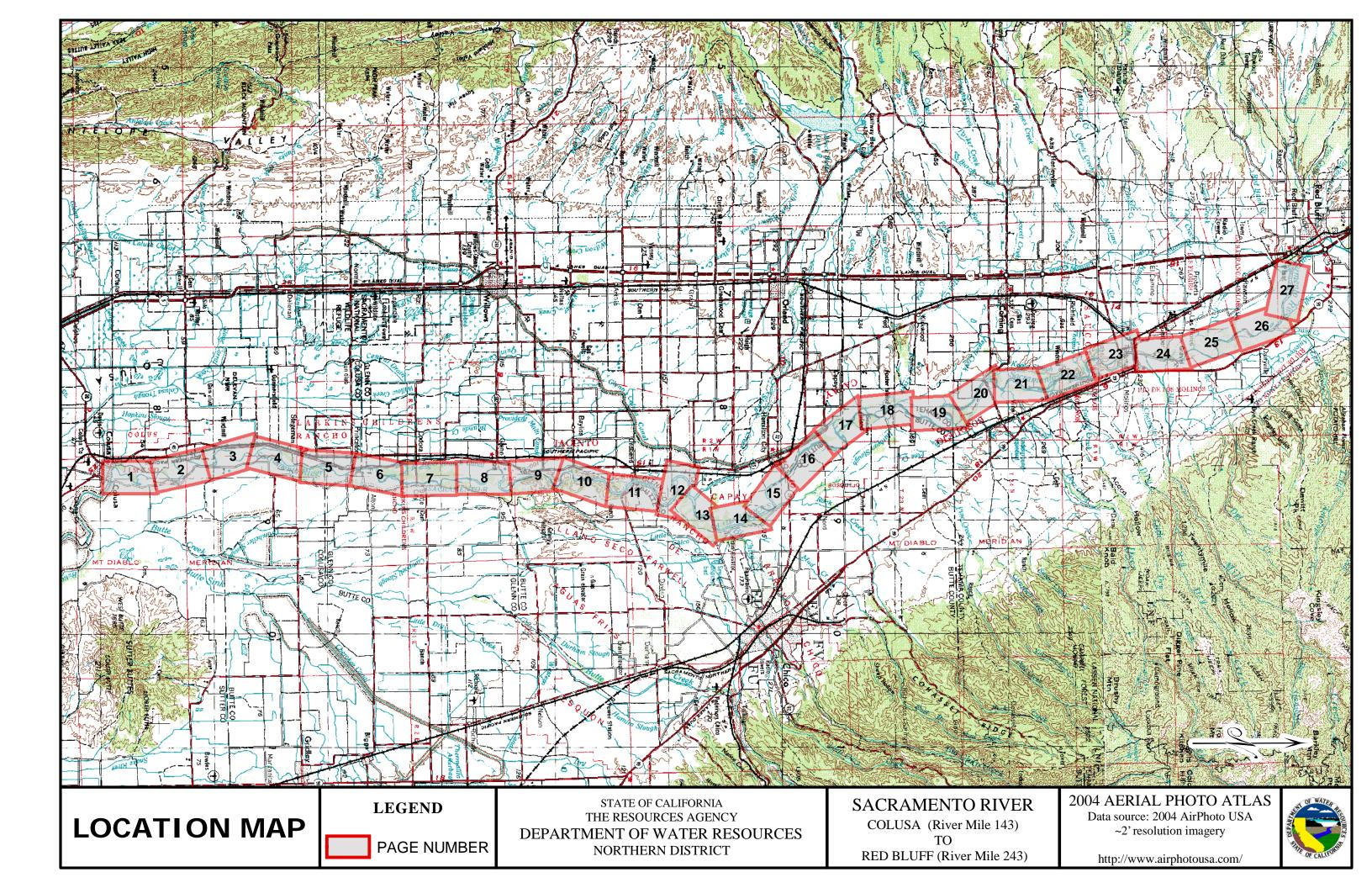
DRAFT
September 2005

STATE OF CALIFORNIA
THE RESOURCES AGENCY
DEPARTMENT OF WATER RESOURCES
NORTHERN DISTRICT

COLUSA, CA (River Mile 143) TO RED BLUFF, CA (River Mile 243)

Data source: 2004 AirPhoto USA Imagery http://www.airphotousa.com







\* Use the scale bar to calculate distances when printed

Digitized from 1991 Aerial Atlas (Source: US Army Corps of Engineers, Sacramento District)

STATE OF CALIFORNIA THE RESOURCES AGENCY DEPARTMENT OF WATER RESOURCES NORTHERN DISTRICT

RED BLUFF (River Mile 243)

KESWICK DAM (River Mile 302)

~2' resolution imagery



\* Use the scale bar to calculate distances when printed

♣ River miles

Digitized from 1991 Aerial Atlas (Source: US Army Corps of Engineers, Sacramento District)

STATE OF CALIFORNIA THE RESOURCES AGENCY DEPARTMENT OF WATER RESOURCES NORTHERN DISTRICT

COLUSA, CA (River Mile 143) RED BLUFF (River Mile 243)

~2' resolution imagery



\* Use the scale bar to calculate distances when printed

♣ River miles

Digitized from 1991 Aerial Atlas (Source: US Army Corps of Engineers, Sacramento District)

STATE OF CALIFORNIA THE RESOURCES AGENCY DEPARTMENT OF WATER RESOURCES NORTHERN DISTRICT

COLUSA, CA (River Mile 143) RED BLUFF (River Mile 243)

Data source: 2004 AirPhoto USA ~2' resolution imagery



\* Use the scale bar to calculate distances when printed

♣ River miles

Digitized from 1991 Aerial Atlas (Source: US Army Corps of Engineers, Sacramento District)

STATE OF CALIFORNIA THE RESOURCES AGENCY DEPARTMENT OF WATER RESOURCES NORTHERN DISTRICT

COLUSA, CA (River Mile 143)

RED BLUFF (River Mile 243)

~2' resolution imagery



\* Use the scale bar to calculate distances when printed in different formats

□ River miles

Digitized from 1991 Aerial Atlas
(Source: US Army Corps of Engineers, Sacramento District)

STATE OF CALIFORNIA
THE RESOURCES AGENCY
DEPARTMENT OF WATER RESOURCES
NORTHERN DISTRICT

SACRAMENTO RIVER COLUSA, CA (River Mile 143) TO

RED BLUFF (River Mile 243)

Data source: 2004 AirPhoto USA ~2' resolution imagery

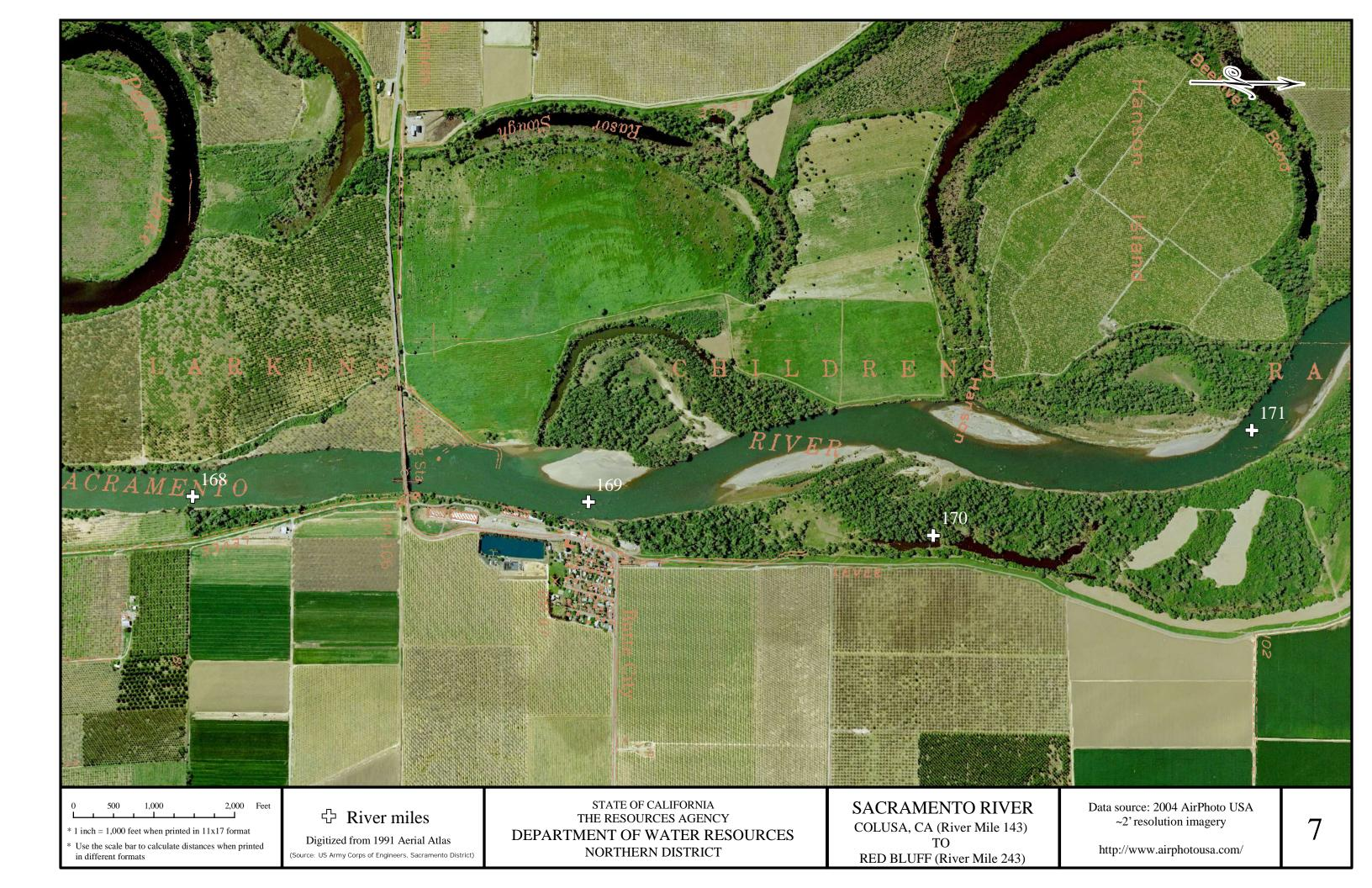


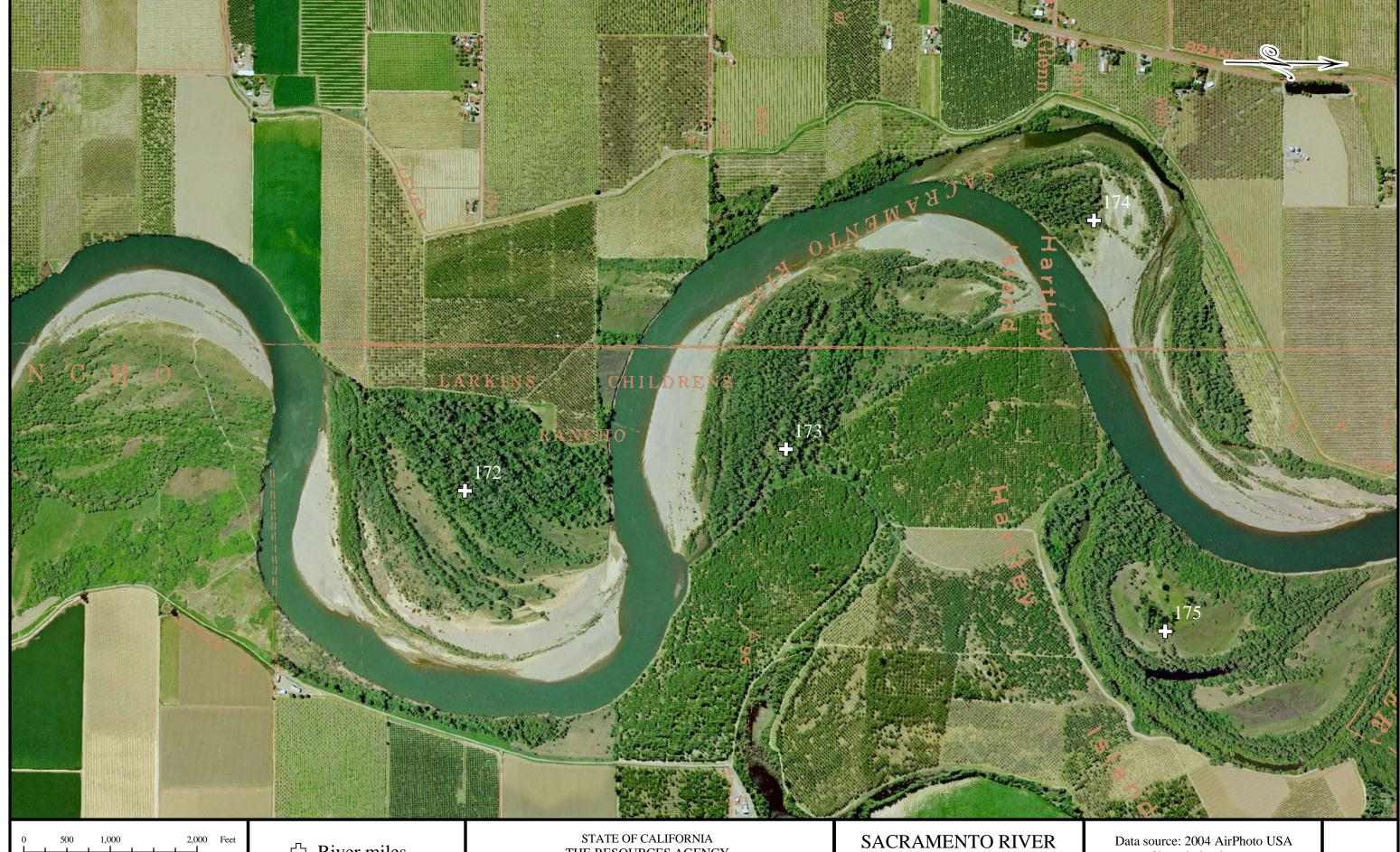
\* Use the scale bar to calculate distances when printed

Digitized from 1991 Aerial Atlas (Source: US Army Corps of Engineers, Sacramento District) DEPARTMENT OF WATER RESOURCES NORTHERN DISTRICT

COLUSA, CA (River Mile 143) RED BLUFF (River Mile 243)

~2' resolution imagery





\* Use the scale bar to calculate distances when printed

♣ River miles

Digitized from 1991 Aerial Atlas (Source: US Army Corps of Engineers, Sacramento District)

STATE OF CALIFORNIA THE RESOURCES AGENCY DEPARTMENT OF WATER RESOURCES NORTHERN DISTRICT

COLUSA, CA (River Mile 143) RED BLUFF (River Mile 243)

~2' resolution imagery



\* Use the scale bar to calculate distances when printed

♣ River miles

Digitized from 1991 Aerial Atlas (Source: US Army Corps of Engineers, Sacramento District)

STATE OF CALIFORNIA THE RESOURCES AGENCY DEPARTMENT OF WATER RESOURCES NORTHERN DISTRICT

COLUSA, CA (River Mile 143)

RED BLUFF (River Mile 243)

~2' resolution imagery



\* Use the scale bar to calculate distances when printed

Digitized from 1991 Aerial Atlas (Source: US Army Corps of Engineers, Sacramento District)

STATE OF CALIFORNIA THE RESOURCES AGENCY DEPARTMENT OF WATER RESOURCES NORTHERN DISTRICT

COLUSA, CA (River Mile 143) RED BLUFF (River Mile 243)

~2' resolution imagery



\* Use the scale bar to calculate distances when printed in different formats

□ River miles

Digitized from 1991 Aerial Atlas
(Source: US Army Corps of Engineers, Sacramento District)

STATE OF CALIFORNIA
THE RESOURCES AGENCY
DEPARTMENT OF WATER RESOURCES
NORTHERN DISTRICT

SACRAMENTO RIVER
COLUSA, CA (River Mile 143)
TO
RED BLUFF (River Mile 243)

ata source: 2004 AirPhoto USA ~2' resolution imagery



\* Use the scale bar to calculate distances when printed in different formats

♣ River miles

Digitized from 1991 Aerial Atlas (Source: US Army Corps of Engineers, Sacramento District)

STATE OF CALIFORNIA THE RESOURCES AGENCY DEPARTMENT OF WATER RESOURCES NORTHERN DISTRICT

SACRAMENTO RIVER COLUSA, CA (River Mile 143) RED BLUFF (River Mile 243)

Data source: 2004 AirPhoto USA ~2' resolution imagery



\* Use the scale bar to calculate distances when printed

Digitized from 1991 Aerial Atlas (Source: US Army Corps of Engineers, Sacramento District) DEPARTMENT OF WATER RESOURCES NORTHERN DISTRICT

COLUSA, CA (River Mile 143) RED BLUFF (River Mile 243)

~2' resolution imagery



\* Use the scale bar to calculate distances when printed

♣ River miles

Digitized from 1991 Aerial Atlas (Source: US Army Corps of Engineers, Sacramento District)

STATE OF CALIFORNIA THE RESOURCES AGENCY DEPARTMENT OF WATER RESOURCES NORTHERN DISTRICT

COLUSA, CA (River Mile 143) RED BLUFF (River Mile 243)

~2' resolution imagery



\* Use the scale bar to calculate distances when printed

Digitized from 1991 Aerial Atlas (Source: US Army Corps of Engineers, Sacramento District) DEPARTMENT OF WATER RESOURCES NORTHERN DISTRICT

COLUSA, CA (River Mile 143) RED BLUFF (River Mile 243)



\* Use the scale bar to calculate distances when printed

Digitized from 1991 Aerial Atlas (Source: US Army Corps of Engineers, Sacramento District) DEPARTMENT OF WATER RESOURCES NORTHERN DISTRICT

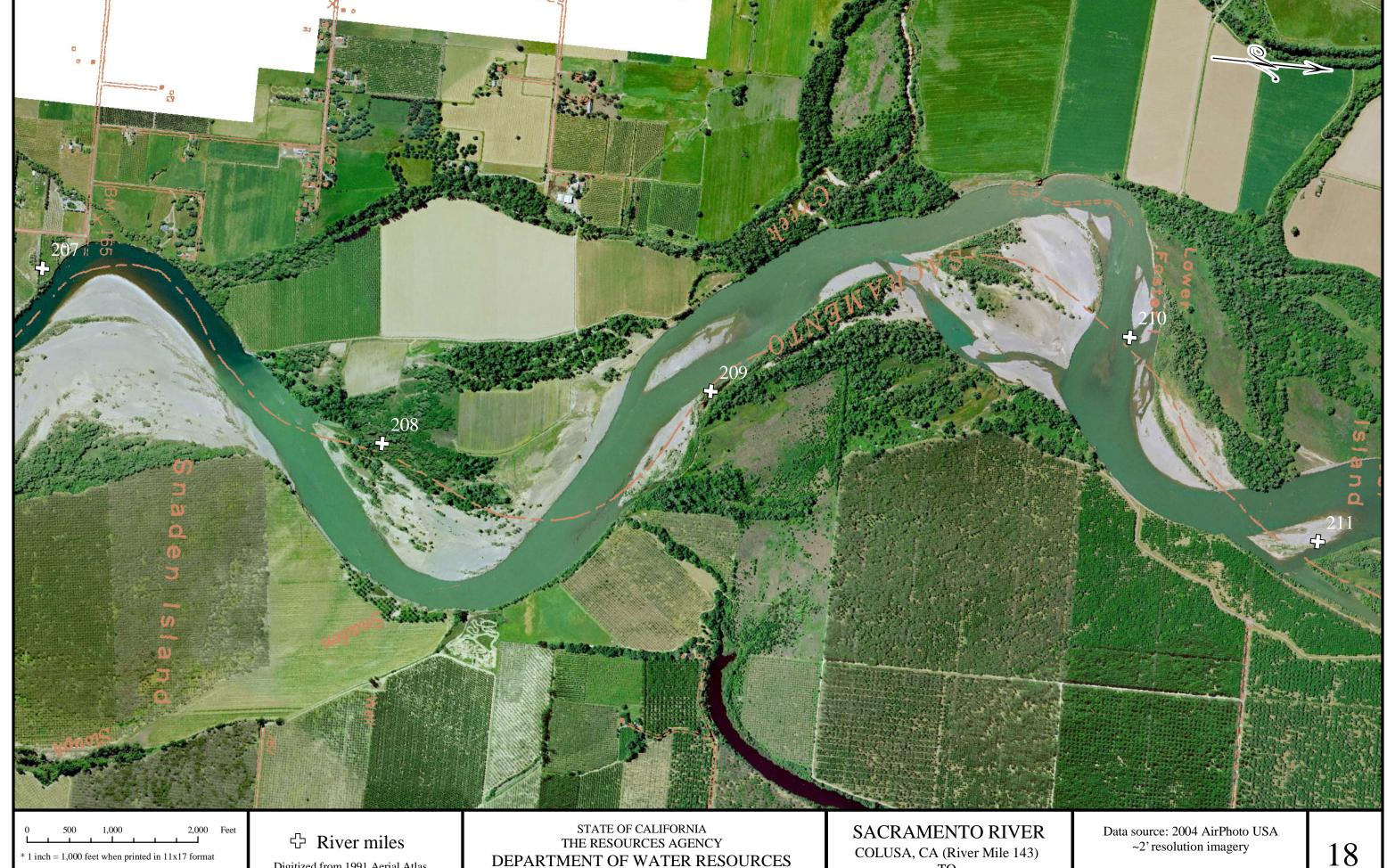
COLUSA, CA (River Mile 143) RED BLUFF (River Mile 243)



\* Use the scale bar to calculate distances when printed in different formats

Digitized from 1991 Aerial Atlas (Source: US Army Corps of Engineers, Sacramento District) DEPARTMENT OF WATER RESOURCES NORTHERN DISTRICT

COLUSA, CA (River Mile 143) RED BLUFF (River Mile 243)



NORTHERN DISTRICT

Digitized from 1991 Aerial Atlas

(Source: US Army Corps of Engineers, Sacramento District)

\* Use the scale bar to calculate distances when printed

18

http://www.airphotousa.com/

RED BLUFF (River Mile 243)



\* Use the scale bar to calculate distances when printed in different formats

♣ River miles

Digitized from 1991 Aerial Atlas (Source: US Army Corps of Engineers, Sacramento District)

STATE OF CALIFORNIA THE RESOURCES AGENCY DEPARTMENT OF WATER RESOURCES NORTHERN DISTRICT

COLUSA, CA (River Mile 143) RED BLUFF (River Mile 243)

~2' resolution imagery



NORTHERN DISTRICT

Digitized from 1991 Aerial Atlas

(Source: US Army Corps of Engineers, Sacramento District)

\* Use the scale bar to calculate distances when printed

in different formats

20

http://www.airphotousa.com/

RED BLUFF (River Mile 243)



\* Use the scale bar to calculate distances when printed

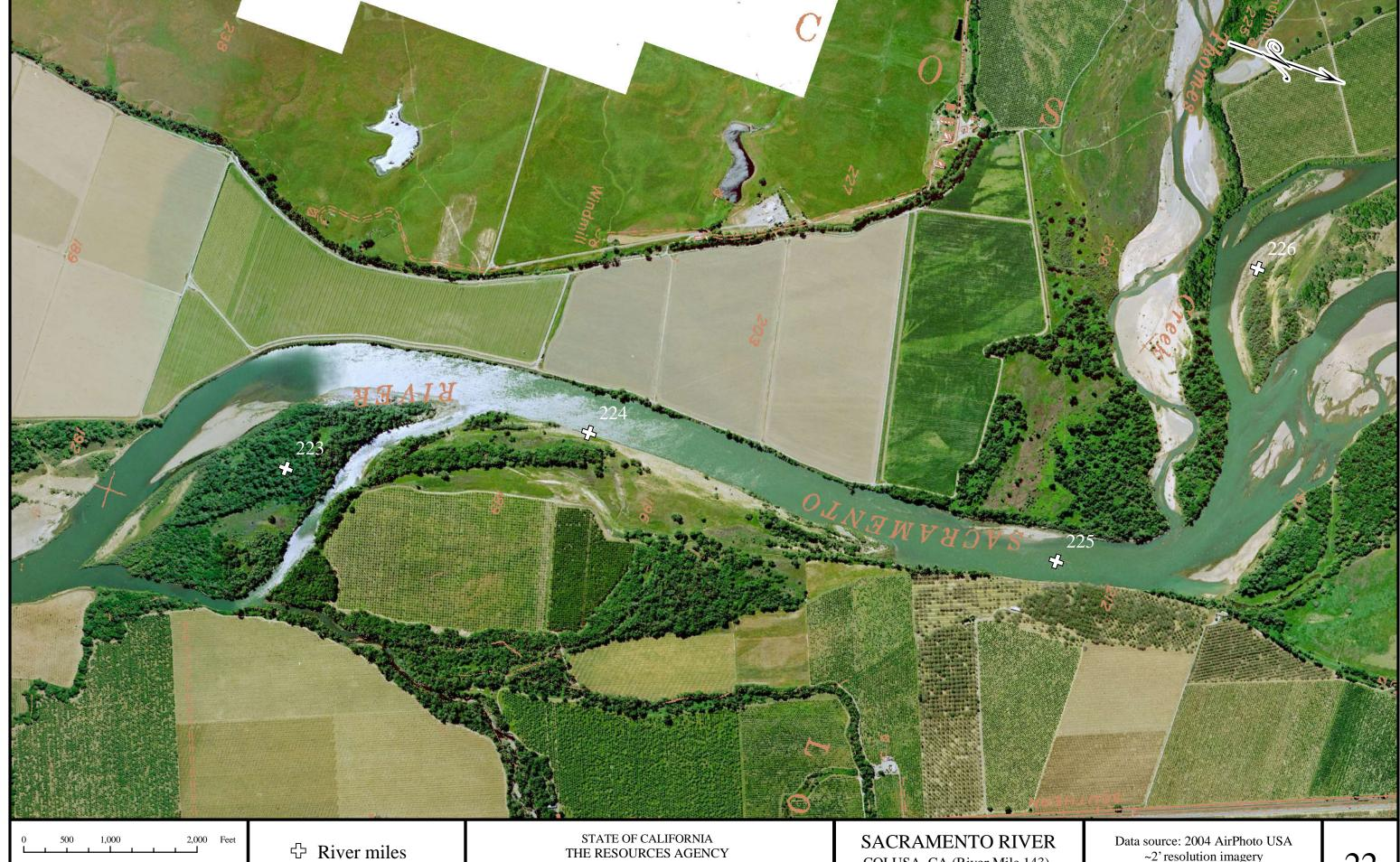
♣ River miles

Digitized from 1991 Aerial Atlas (Source: US Army Corps of Engineers, Sacramento District)

STATE OF CALIFORNIA THE RESOURCES AGENCY DEPARTMENT OF WATER RESOURCES NORTHERN DISTRICT

COLUSA, CA (River Mile 143) RED BLUFF (River Mile 243)

~2' resolution imagery




\* Use the scale bar to calculate distances when printed

Digitized from 1991 Aerial Atlas (Source: US Army Corps of Engineers, Sacramento District)

STATE OF CALIFORNIA THE RESOURCES AGENCY DEPARTMENT OF WATER RESOURCES NORTHERN DISTRICT

COLUSA, CA (River Mile 143) RED BLUFF (River Mile 243)

~2' resolution imagery



\* Use the scale bar to calculate distances when printed

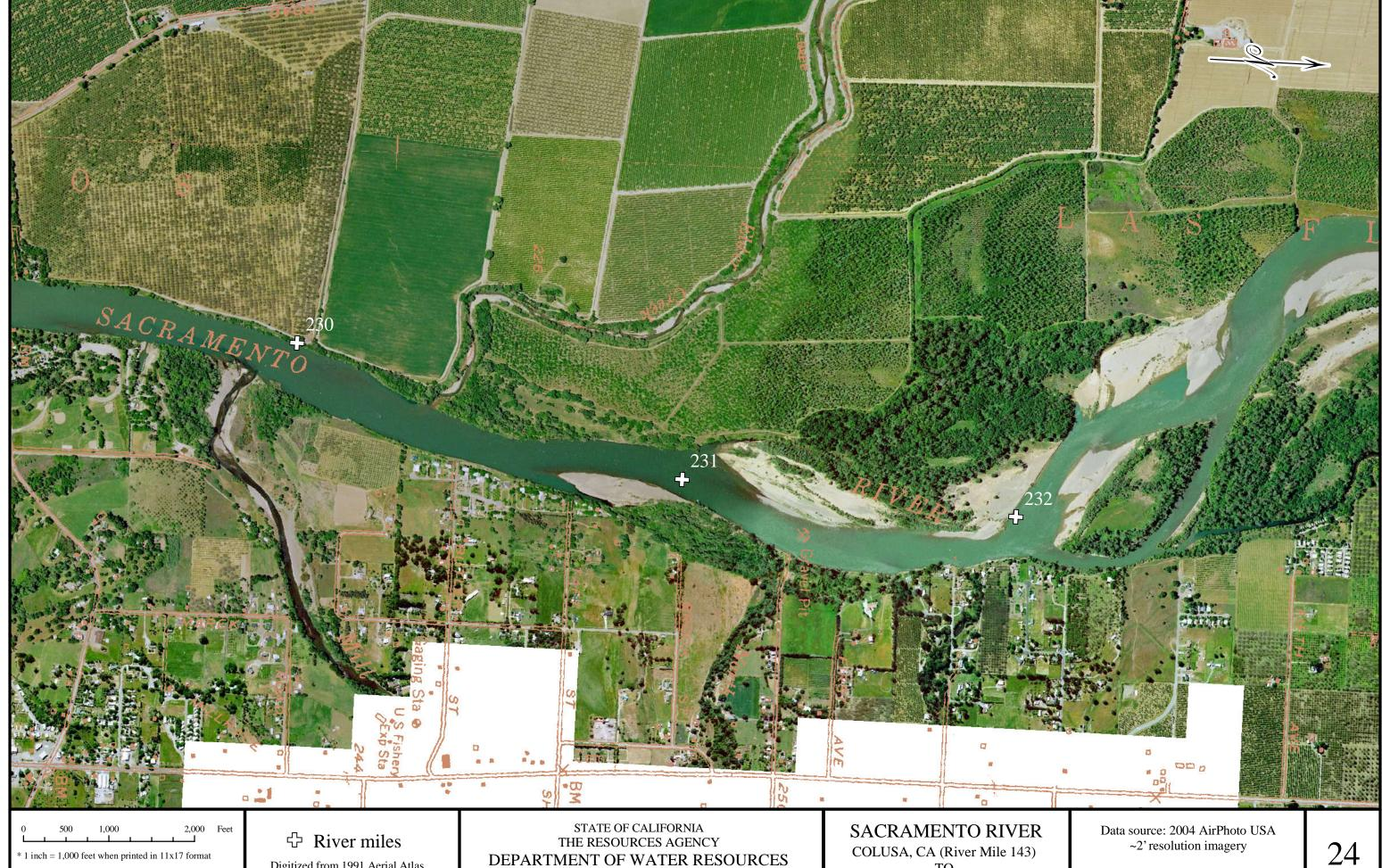
♣ River miles

Digitized from 1991 Aerial Atlas (Source: US Army Corps of Engineers, Sacramento District)

STATE OF CALIFORNIA THE RESOURCES AGENCY DEPARTMENT OF WATER RESOURCES NORTHERN DISTRICT

COLUSA, CA (River Mile 143) RED BLUFF (River Mile 243)

~2' resolution imagery



\* Use the scale bar to calculate distances when printed in different formats

Digitized from 1991 Aerial Atlas (Source: US Army Corps of Engineers, Sacramento District) DEPARTMENT OF WATER RESOURCES NORTHERN DISTRICT

RED BLUFF (River Mile 243)



\* Use the scale bar to calculate distances when printed in different formats

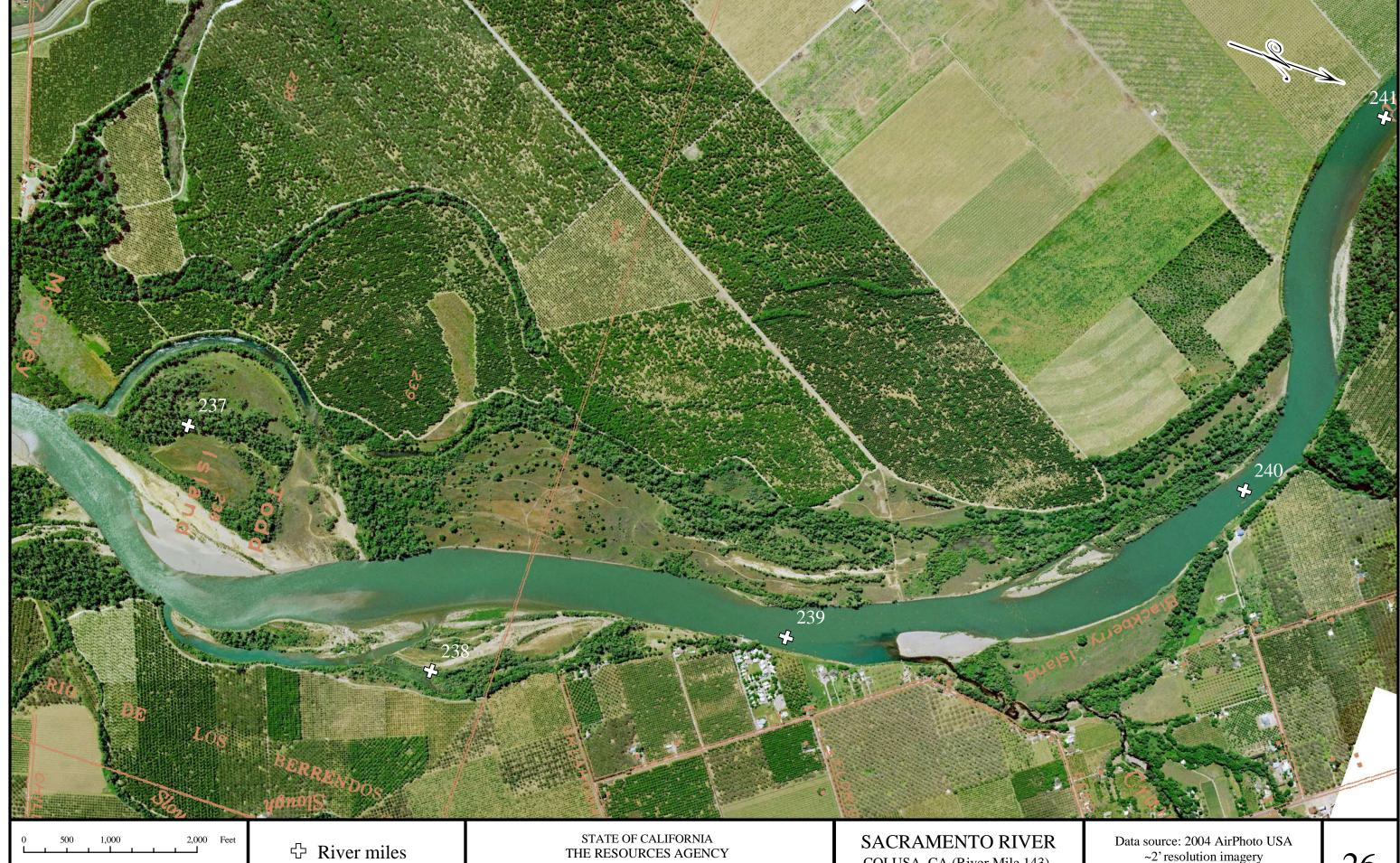
♣ River miles

Digitized from 1991 Aerial Atlas (Source: US Army Corps of Engineers, Sacramento District)

STATE OF CALIFORNIA THE RESOURCES AGENCY DEPARTMENT OF WATER RESOURCES NORTHERN DISTRICT

COLUSA, CA (River Mile 143) RED BLUFF (River Mile 243)

~2' resolution imagery




\* Use the scale bar to calculate distances when printed

Digitized from 1991 Aerial Atlas (Source: US Army Corps of Engineers, Sacramento District)

STATE OF CALIFORNIA THE RESOURCES AGENCY DEPARTMENT OF WATER RESOURCES NORTHERN DISTRICT

COLUSA, CA (River Mile 143) RED BLUFF (River Mile 243)

~2' resolution imagery



\* Use the scale bar to calculate distances when printed

Digitized from 1991 Aerial Atlas (Source: US Army Corps of Engineers, Sacramento District) DEPARTMENT OF WATER RESOURCES NORTHERN DISTRICT

COLUSA, CA (River Mile 143) RED BLUFF (River Mile 243)

~2' resolution imagery