



Sacramento River Aerial Atlas

Red Bluff (River Mile 243) to Keswick Dam (River Mile 302)


Derived From WR-BNE-C 1:7,200 Color Photos

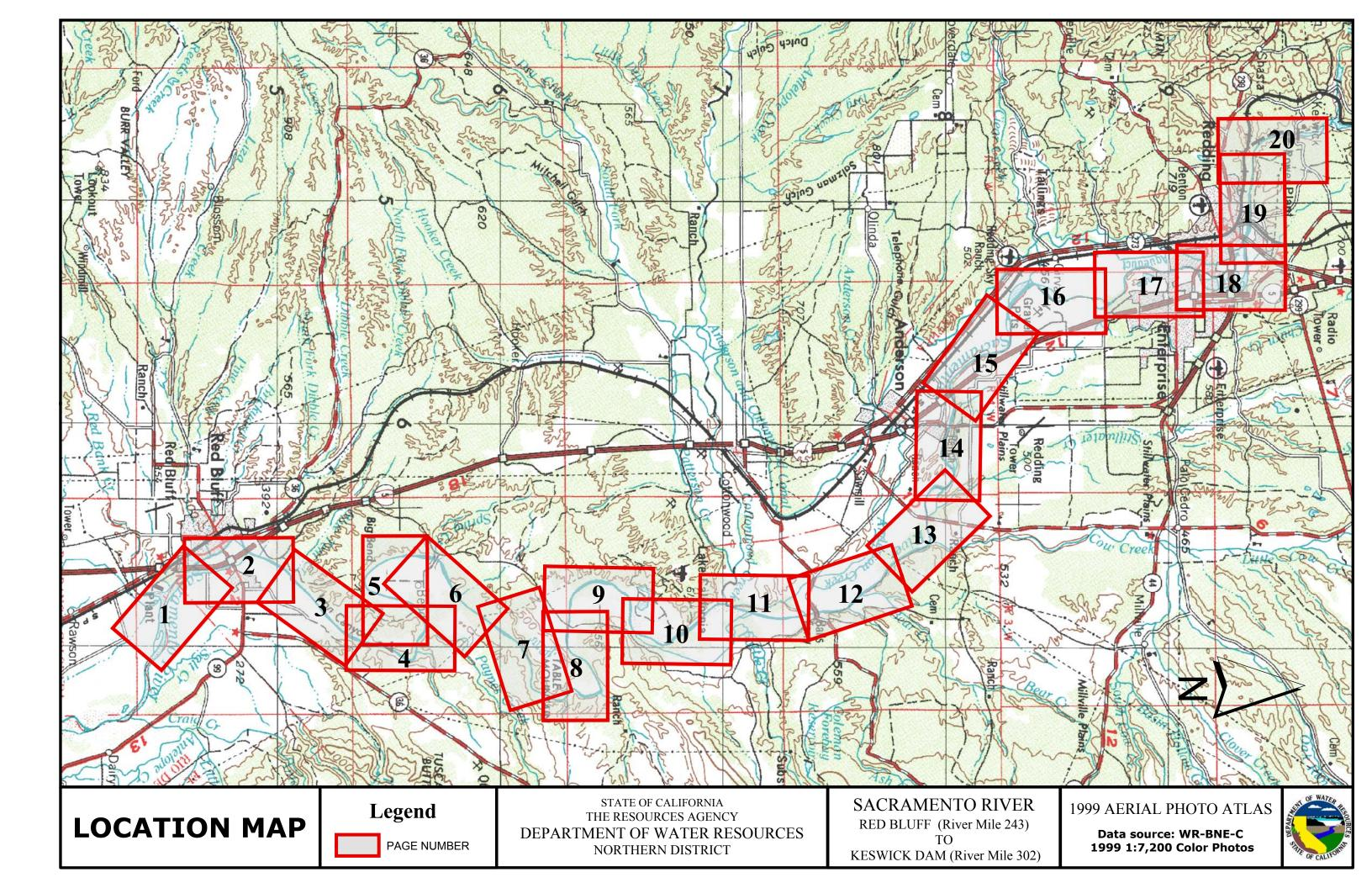
flown on May 24, 1999


DRAFT July 2002

STATE OF CALIFORNIA
THE RESOURCES AGENCY
DEPARTMENT OF WATER RESOURCES
NORTHERN DISTRICT









* Use the scale bar to calculate distances when printed in different formats

♣ River miles

Digitized from 1991 Aerial Atlas (Source: US Army Corps of Engineers, Sacramento District)

STATE OF CALIFORNIA THE RESOURCES AGENCY DEPARTMENT OF WATER RESOURCES NORTHERN DISTRICT

RED BLUFF (River Mile 243) TO

KESWICK DAM (River Mile 302)



* Use the scale bar to calculate distances when printed in different formats


♣ River miles

Digitized from 1991 Aerial Atlas
(Source: US Army Corps of Engineers, Sacramento District)

STATE OF CALIFORNIA
THE RESOURCES AGENCY
DEPARTMENT OF WATER RESOURCES
NORTHERN DISTRICT

SACRAMENTO RIVER
RED BLUFF (River Mile 243)

TO
KESWICK DAM (River Mile 302)




* Use the scale bar to calculate distances when printed in different formats

♣ River miles

Digitized from 1991 Aerial Atlas (Source: US Army Corps of Engineers, Sacramento District)

STATE OF CALIFORNIA THE RESOURCES AGENCY DEPARTMENT OF WATER RESOURCES NORTHERN DISTRICT

RED BLUFF (River Mile 243) TO KESWICK DAM (River Mile 302)




* Use the scale bar to calculate distances when printed in different formats

Digitized from 1991 Aerial Atlas (Source: US Army Corps of Engineers, Sacramento District)

STATE OF CALIFORNIA THE RESOURCES AGENCY DEPARTMENT OF WATER RESOURCES NORTHERN DISTRICT

RED BLUFF (River Mile 243) TO KESWICK DAM (River Mile 302)




* Use the scale bar to calculate distances when printed in different formats

♣ River miles

Digitized from 1991 Aerial Atlas (Source: US Army Corps of Engineers, Sacramento District)

STATE OF CALIFORNIA THE RESOURCES AGENCY DEPARTMENT OF WATER RESOURCES NORTHERN DISTRICT

RED BLUFF (River Mile 243) KESWICK DAM (River Mile 302)



* Use the scale bar to calculate distances when printed in different formats

♣ River miles

Digitized from 1991 Aerial Atlas
(Source: US Army Corps of Engineers, Sacramento District)

STATE OF CALIFORNIA
THE RESOURCES AGENCY
DEPARTMENT OF WATER RESOURCES
NORTHERN DISTRICT

SACRAMENTO RIVER
RED BLUFF (River Mile 243)
TO
KESWICK DAM (River Mile 302)



* Use the scale bar to calculate distances when printed in different formats

Digitized from 1991 Aerial Atlas (Source: US Army Corps of Engineers, Sacramento District)

STATE OF CALIFORNIA THE RESOURCES AGENCY DEPARTMENT OF WATER RESOURCES NORTHERN DISTRICT

RED BLUFF (River Mile 243) TO KESWICK DAM (River Mile 302)



* Use the scale bar to calculate distances when printed in different formats

♣ River miles

Digitized from 1991 Aerial Atlas
(Source: US Army Corps of Engineers, Sacramento District)

STATE OF CALIFORNIA
THE RESOURCES AGENCY
DEPARTMENT OF WATER RESOURCES
NORTHERN DISTRICT

SACRAMENTO RIVER
RED BLUFF (River Mile 243)
TO
KESWICK DAM (River Mile 302)



* Use the scale bar to calculate distances when printed in different formats

♣ River miles

Digitized from 1991 Aerial Atlas
(Source: US Army Corps of Engineers, Sacramento District)

STATE OF CALIFORNIA
THE RESOURCES AGENCY
DEPARTMENT OF WATER RESOURCES
NORTHERN DISTRICT

SACRAMENTO RIVER
RED BLUFF (River Mile 243)
TO
KESWICK DAM (River Mile 302)



* Use the scale bar to calculate distances when printed in different formats

□ River miles

Digitized from 1991 Aerial Atlas
(Source: US Army Corps of Engineers, Sacramento District)

STATE OF CALIFORNIA
THE RESOURCES AGENCY
DEPARTMENT OF WATER RESOURCES
NORTHERN DISTRICT

SACRAMENTO RIVER
RED BLUFF (River Mile 243)
TO
KESWICK DAM (River Mile 302)



* Use the scale bar to calculate distances when printed in different formats

♣ River miles

Digitized from 1991 Aerial Atlas (Source: US Army Corps of Engineers, Sacramento District)

STATE OF CALIFORNIA
THE RESOURCES AGENCY
DEPARTMENT OF WATER RESOURCES
NORTHERN DISTRICT

SACRAMENTO RIVER
RED BLUFF (River Mile 243)

TO
KESWICK DAM (River Mile 302)



* Use the scale bar to calculate distances when printed in different formats

♣ River miles

Digitized from 1991 Aerial Atlas (Source: US Army Corps of Engineers, Sacramento District)

STATE OF CALIFORNIA
THE RESOURCES AGENCY
DEPARTMENT OF WATER RESOURCES
NORTHERN DISTRICT

SACRAMENTO RIVER
RED BLUFF (River Mile 243)
TO

KESWICK DAM (River Mile 302)



* Use the scale bar to calculate distances when printed in different formats

♣ River miles

Digitized from 1991 Aerial Atlas
(Source: US Army Corps of Engineers, Sacramento District)

STATE OF CALIFORNIA
THE RESOURCES AGENCY
DEPARTMENT OF WATER RESOURCES
NORTHERN DISTRICT

SACRAMENTO RIVER
RED BLUFF (River Mile 243)
TO
KESWICK DAM (River Mile 302)



* Use the scale bar to calculate distances when printed in different formats

♣ River miles

Digitized from 1991 Aerial Atlas
(Source: US Army Corps of Engineers, Sacramento District)

STATE OF CALIFORNIA
THE RESOURCES AGENCY
DEPARTMENT OF WATER RESOURCES
NORTHERN DISTRICT

SACRAMENTO RIVER
RED BLUFF (River Mile 243)
TO
KESWICK DAM (River Mile 302)



* Use the scale bar to calculate distances when printed in different formats

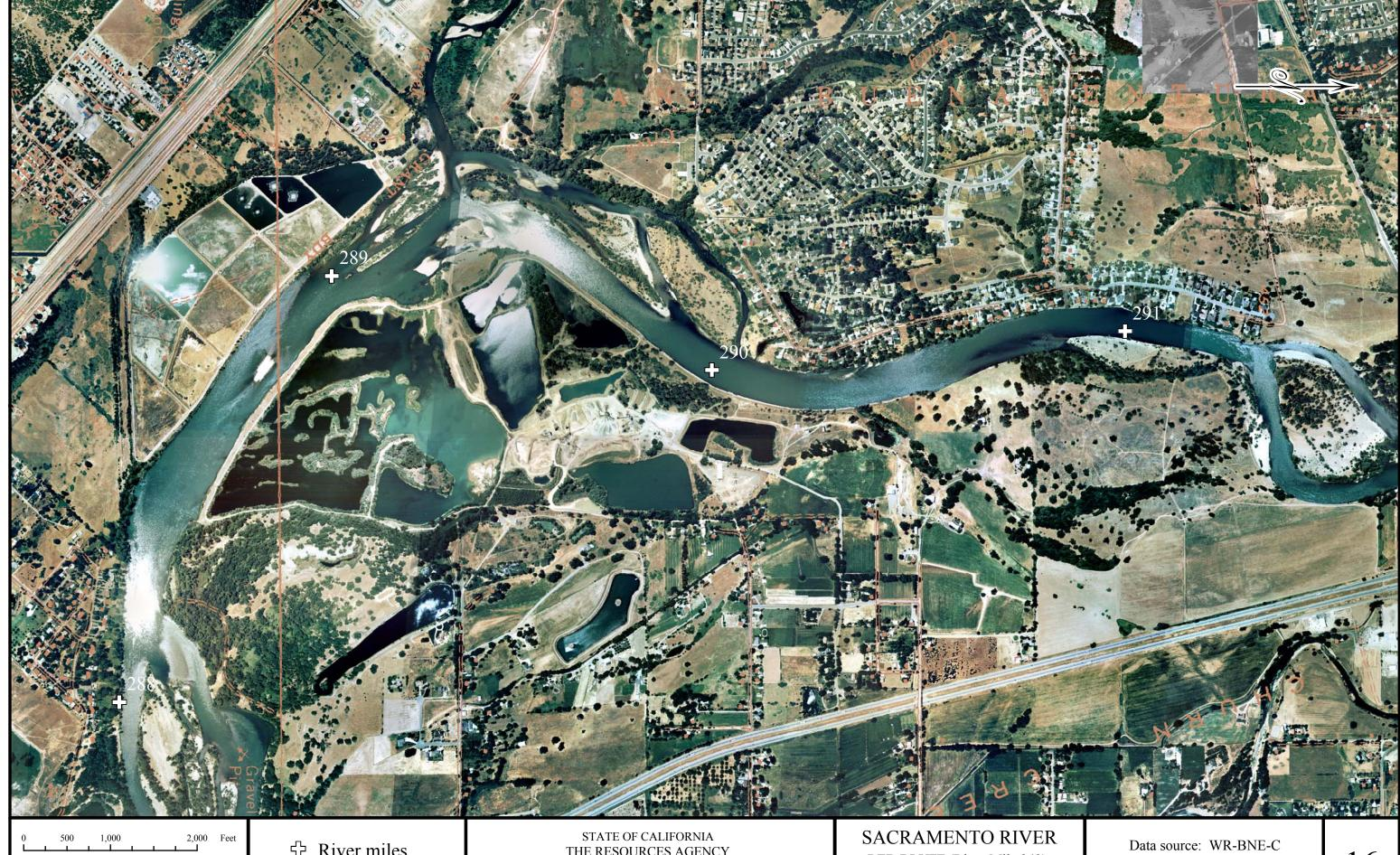
♣ River miles

Digitized from 1991 Aerial Atlas
(Source: US Army Corps of Engineers, Sacramento District)

STATE OF CALIFORNIA
THE RESOURCES AGENCY
DEPARTMENT OF WATER RESOURCES
NORTHERN DISTRICT

SACRAMENTO RIVER
RED BLUFF (River Mile 243)
TO

KESWICK DAM (River Mile 302)



* Use the scale bar to calculate distances when printed in different formats

♣ River miles

Digitized from 1991 Aerial Atlas (Source: US Army Corps of Engineers, Sacramento District)

STATE OF CALIFORNIA THE RESOURCES AGENCY DEPARTMENT OF WATER RESOURCES NORTHERN DISTRICT

RED BLUFF (River Mile 243)

KESWICK DAM (River Mile 302)



* Use the scale bar to calculate distances when printed in different formats

♣ River miles

Digitized from 1991 Aerial Atlas (Source: US Army Corps of Engineers, Sacramento District)

STATE OF CALIFORNIA THE RESOURCES AGENCY DEPARTMENT OF WATER RESOURCES NORTHERN DISTRICT

RED BLUFF (River Mile 243) KESWICK DAM (River Mile 302)



* Use the scale bar to calculate distances when printed in different formats

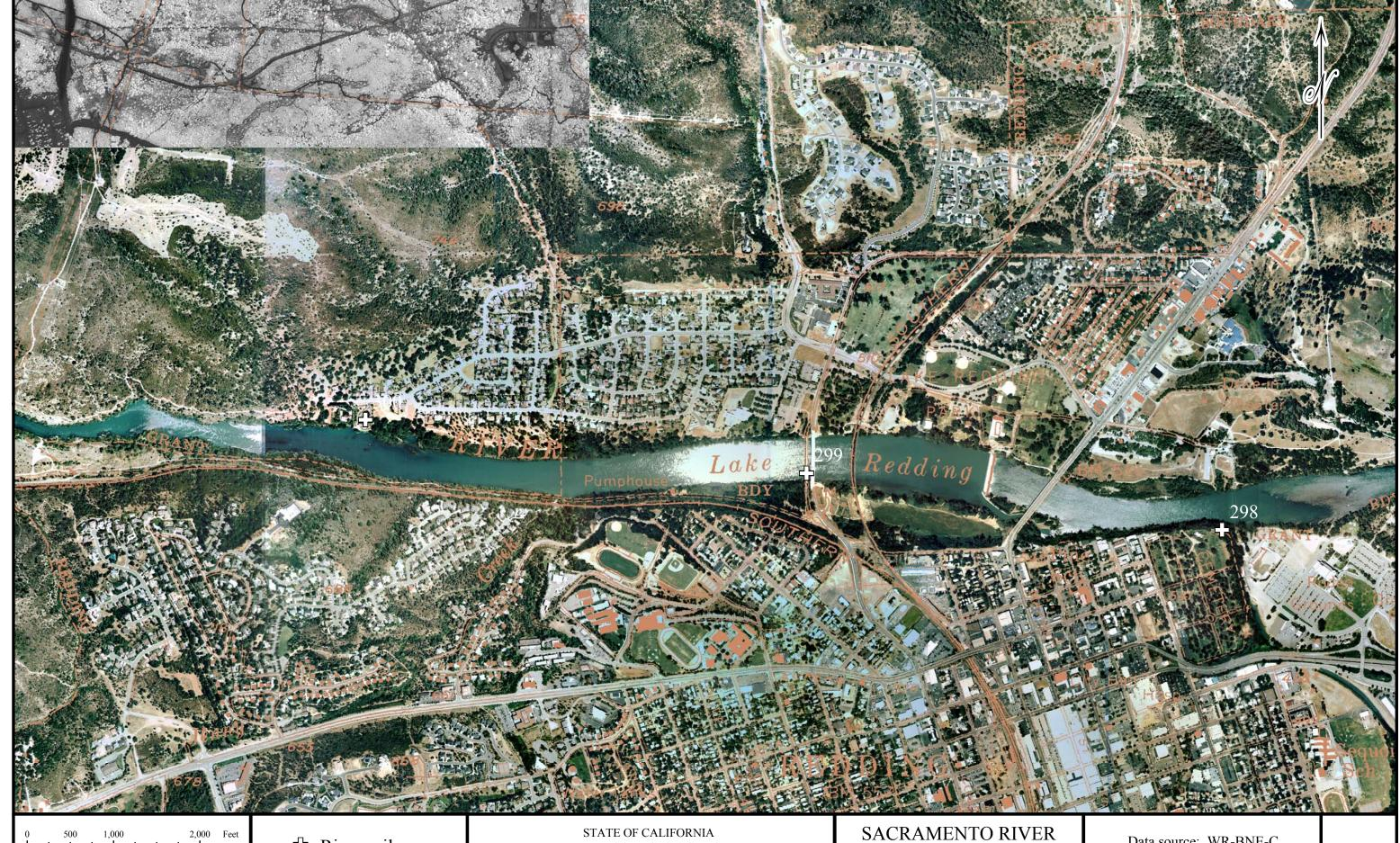
♣ River miles

Digitized from 1991 Aerial Atlas
(Source: US Army Corps of Engineers, Sacramento District)

STATE OF CALIFORNIA
THE RESOURCES AGENCY
DEPARTMENT OF WATER RESOURCES
NORTHERN DISTRICT

SACRAMENTO RIVER
RED BLUFF (River Mile 243)

TO
KESWICK DAM (River Mile 302)



* Use the scale bar to calculate distances when printed in different formats

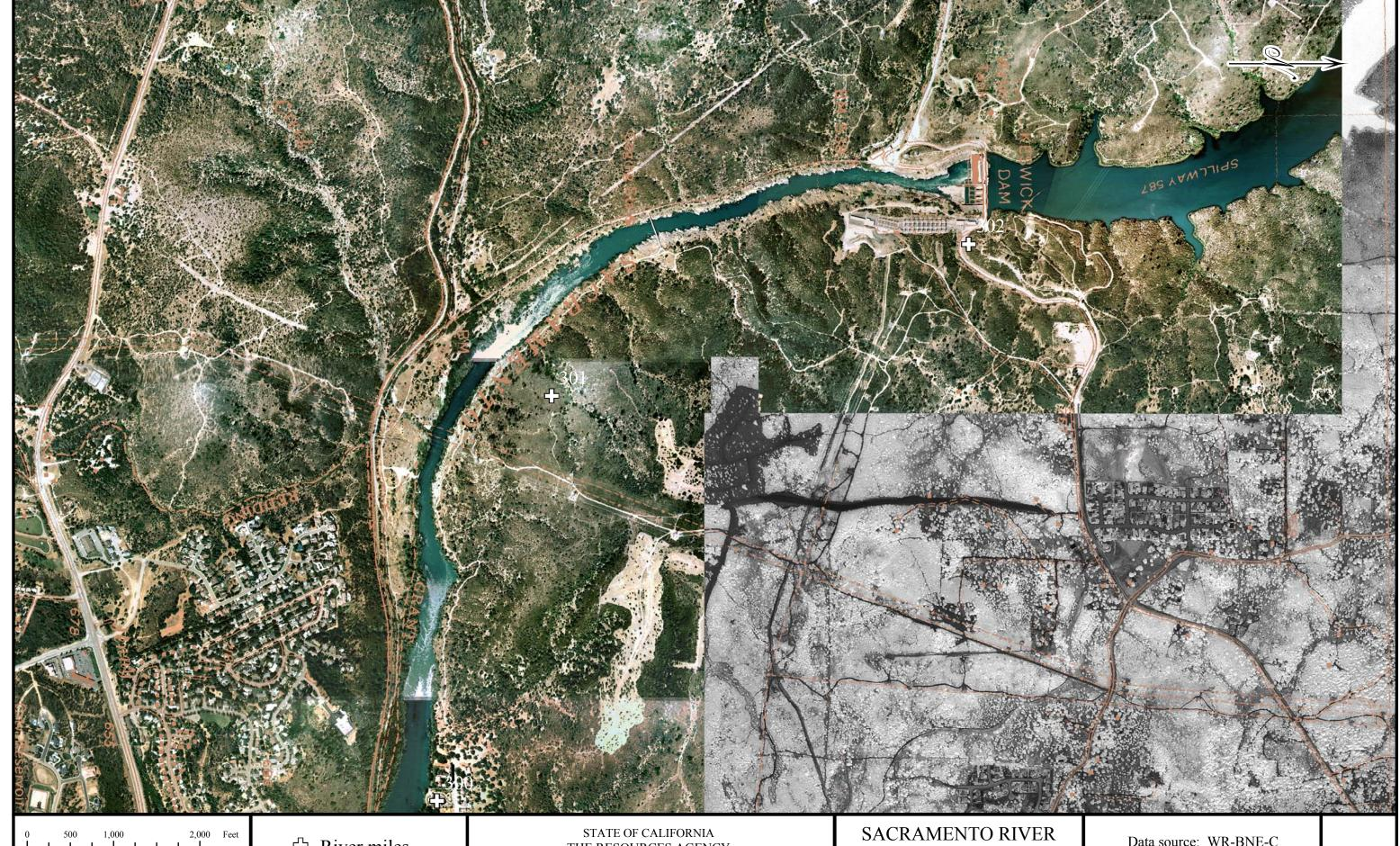
♣ River miles

Digitized from 1991 Aerial Atlas
(Source: US Army Corps of Engineers, Sacramento District)

STATE OF CALIFORNIA
THE RESOURCES AGENCY
DEPARTMENT OF WATER RESOURCES
NORTHERN DISTRICT

SACRAMENTO RIVER
RED BLUFF (River Mile 243)
TO

KESWICK DAM (River Mile 302)



* Use the scale bar to calculate distances when printed in different formats

♣ River miles

Digitized from 1991 Aerial Atlas (Source: US Army Corps of Engineers, Sacramento District)

STATE OF CALIFORNIA THE RESOURCES AGENCY DEPARTMENT OF WATER RESOURCES NORTHERN DISTRICT

RED BLUFF (River Mile 243) KESWICK DAM (River Mile 302)